SUPPLEMENTAL ANNEX – List of Assets

Wiltshire Council

Cabinet Capital Assets Committee

17th January 2017

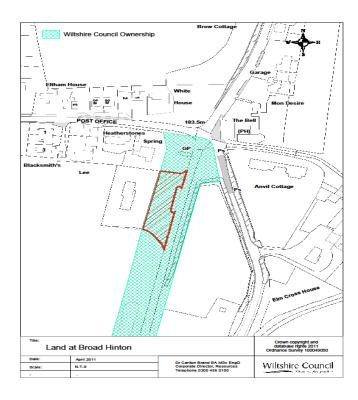
SITE DETAILS

<u>SITE 1.</u>

Broad Hinton – Land adjoining Tom Gallagher Van Centre

UPRN - 07009S1

Location Plan – Site Extent Subject to Survey (Not to Scale)



SITE 2.

Chippenham – Land at Darcy Close

UPRN - 10002S1

Location Plan – Site Extent Subject to Survey (Not to Scale)



Rawlings Green Chippenham

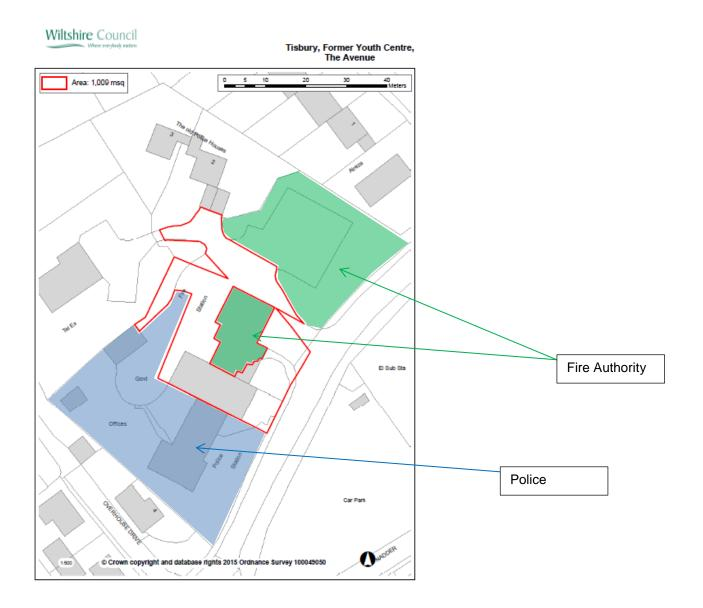
Date: 19 Feb 2015 Centre Coordinate: 392,933 173,917



SITE 3.

Tisbury - Former Youth Centre

Location Plan - Site Extent Subject to Survey (Not to Scale)

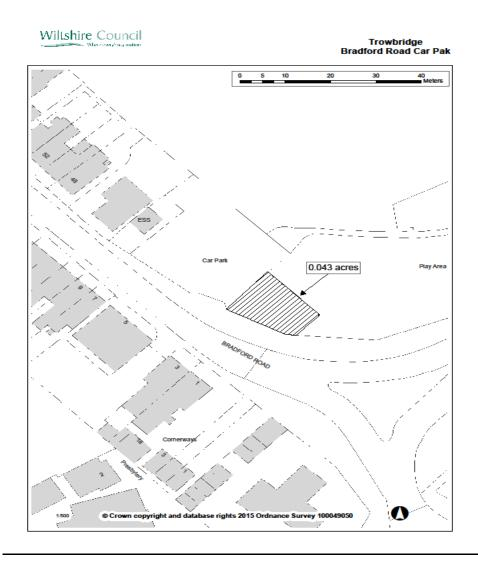


<u>SITE 4.</u>

Trowbridge – Bradford Road Car Park

UPRN – 20317S2

Location Plan - Site Extent Subject to Survey (Not to Scale)

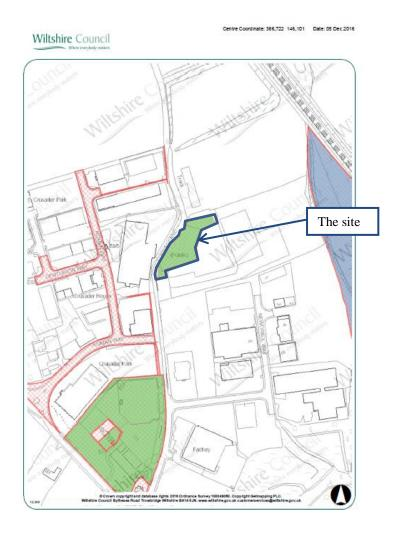


SITE 5.

Warminster – former Household Recycling Centre, Furnax Lane

UPRN – 01310S1

Location Plan – Site Extent Subject to Survey (Not to Scale)

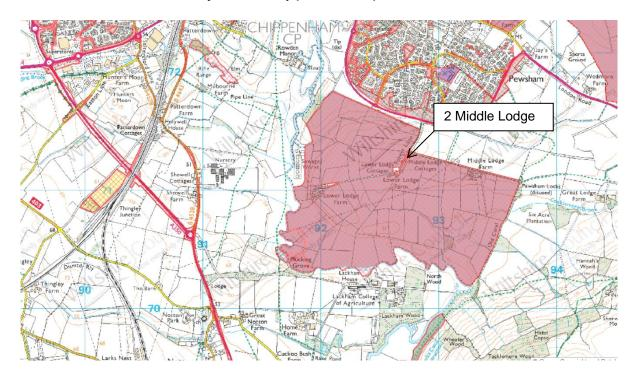


<u>SITE 6</u>

2 Middle Lodge, Pewsham, Chippenham, Wiltshire, SN15 3QY

UPRN – 03046S8

Location Plan – Site Extent Subject to Survey (Not to Scale)



<u>SITE 7.</u>

Corsham Railway Embankment, South Side - Parcel of land

UPRN – Part of 10125S1

Location Plan - site for transfer denoted by pink shading

